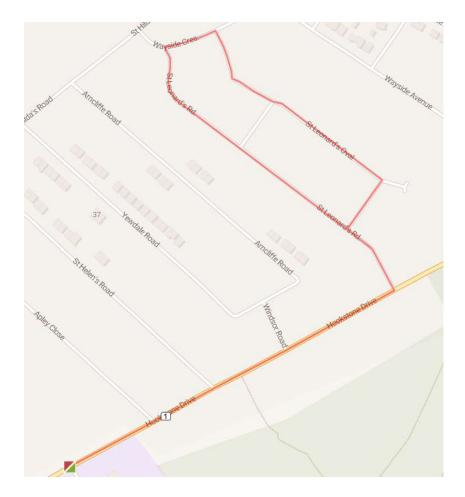
SJF - WINTER ROUTE 3 - 1 MILE

https://gb.mapometer.com/running/route 5471229.html



R out of school grounds (use path) – cross Hookstone Dr at crossing (2nd set lights) – L onto St Leonard's Rd – R onto Wayside Cres – R onto Wayside Gr – onto St Leonard's Oval – L onto St Leonard's Rd – R onto Hookstone Dr (side roads!) – cross at crossing and back to base.

SJF-WINTER ROUTE 3-2 MILE

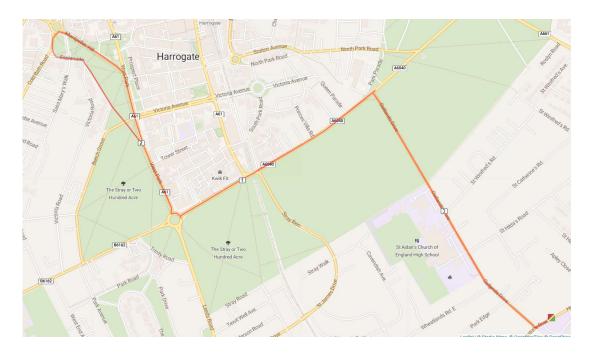
https://gb.mapometer.com/running/route 5471215.html



L out of school grounds (use path) – cross Hookstone Dr at crossing (2nd set lights) – R onto Oatlands Dr (side roads!) – cross when safe to do so (slippy grass!) – cross York Place at crossing – L along York Place (side roads!) to Station Parade – cross York Place at crossing to run down Stray Rein – R onto footpath (just before houses) – over footbridge – L onto Cherry Tree Walk – onto Tewit Well Road – L onto Langcliffe Ave East – onto Wheatlands Rd East – R onto Hornbeam Cres – L onto Hookstone Rd then onto Hookstone Dr (side roads!) – cross at crossing and back to base.

SJF-WINTER ROUTE 3-3 MILE

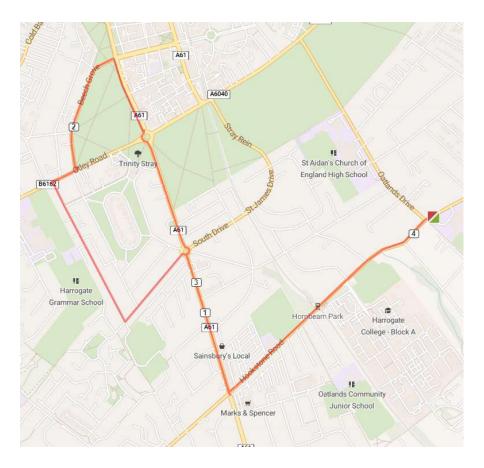
https://gb.mapometer.com/running/route 5471220.html



L out of school grounds (use path) – cross Hookstone Dr at crossing (2nd set lights) – R onto Oatlands Dr – cross when safe to do so (slippy grass!) – cross York Pl at crossing – L along Knaresborough Rd/York Pl (side roads!) – R onto West Park – cross at crossing – L onto Montpellier Hill – L onto Cold Bath Rd – L onto Esplanade – R onto Byron Walk – R onto West Park – L onto York Place (side roads!) – R onto Oatlands Dr - L onto Hookstone Dr – cross at crossing and back to base.

SJF-WINTER ROUTE 3-4 MILE

https://gb.mapometer.com/running/route 5471226.html



L out of school grounds (use path) – cross Hookstone Dr at crossing (2nd set lights) – cross Oatlands Dr onto Hookstone Rd (side roads!) – R onto Leeds Rd (side roads!) – over roundabouts onto West Park – L onto Beech Gr – R onto Otley Rd – cross road and L onto West End Ave – L onto St Georges Rd – R onto Leeds Rd – L onto Hookstone Rd then onto Hookstone Dr (side roads!) – cross at crossing and back to base.